

A. Quinton White, Jr., Ph.D. Executive Director

Gerry Pinto, Ph.D.
Associate Research Scientist



Duval County Manatee Research Project










Funded: City Of Jacksonville

Developed: Jacksonville Waterways Commission

Research: Jacksonville University

Classification of Sirenians



- Order: Sirenia (manatees & dugongs)
- Family: Trichechidae (manatees)
- Genus species/subspecies:
 - ◆ Trichechus manatus West Indian
 - ◆ Trichechus manatus latirostris Florida
 - ◆ Trichechus manatus manatus Antillean
 - Trichechus inunguis Amazonian
 - ◆ Trichechus senegalensis West African

Classification of Sirenians



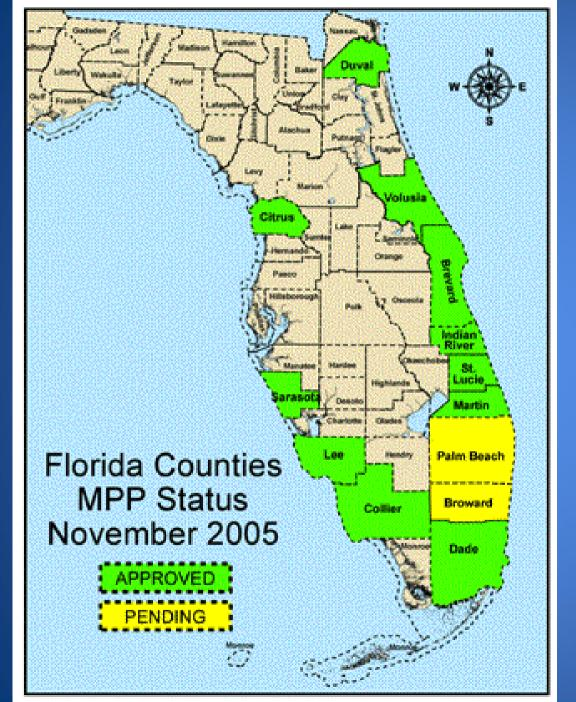
- Order: Sirenia (manatees & dugongs)
- Family: Dugongidae (dugongs & sea cow)
- Genus species:
- Dugong dugon (dugong)
- Hydrodamalis gigas (extinct Steller's sea cow)
- 1741-1768 Artic Waters of the Bering Strait
 (30ft and 4400 Lbs)

Federal and State laws protect manatees.



- US Endangered Species Act of 1973
 Federal law violation: \$100, 000 and/or 1 Yr.
- Florida Manatee Sanctuary Act in 1978, allowing the state to establish and enforce boating restrictions in important manatee habitats by Florida Fish and Wildlife Conservation Commission (FWCC).
 State law violation: \$500 and/or up to 60 d.





State approved MPP's

Brevard	2003
Broward	2007
Citrus	1991
Collier	1995
Miami-Dade	1995
Duval	1999
Lee	2004
Indian River	2000
Martin MPP	2002
Martin BFSP	2002
Palm Beach	2007
Sarasota	2004
St. Lucie	2002
Volusia	2005

2006

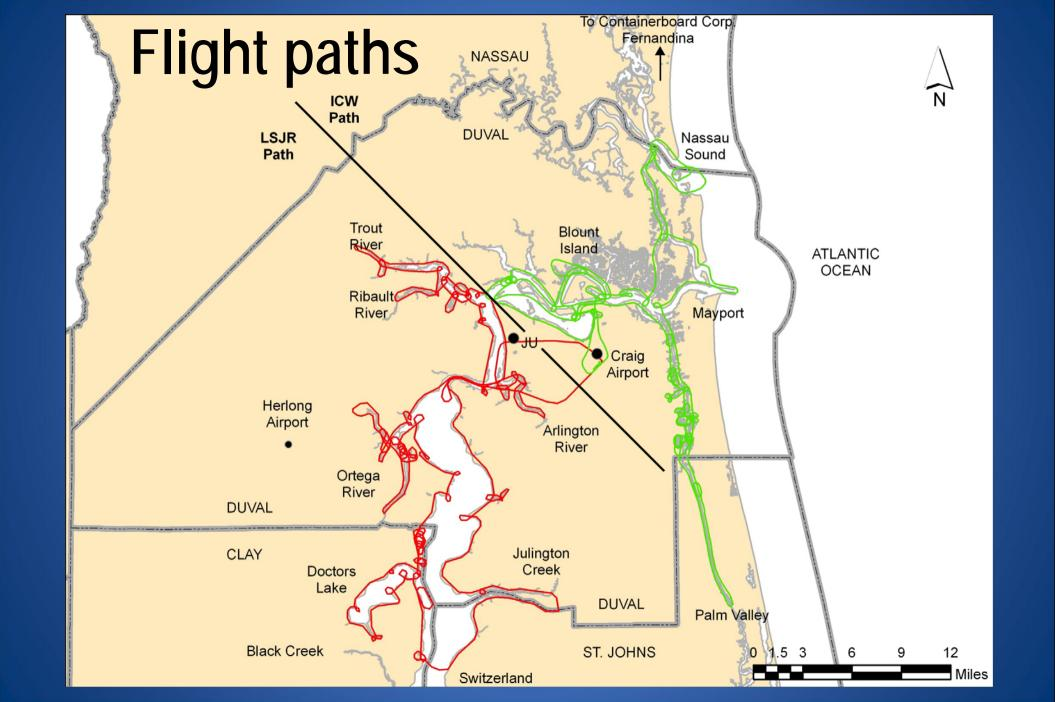
Clay

Research Project Components



- Aerial surveys
- Submerged Aquatic Vegetation (SAV)
- Water quality monitoring
- Inventory of boat facilities
- Vessel traffic studies
- Power plant surveys
- Manatee protection
- Manatee education and awareness

	<u>Year</u>	<u>Date</u>	<u>East</u>	<u>West</u>	<u>Total</u>
Synoptic	1991	January 23–24	687	580	1,267
	1991	February 17–18	828	650	1,478
	1992	January 17–18	904	940	1,844
	1995	January 21–22	669	787	1,456
	1995	February 06–07	917	906	1,823
	1996	January 09–10	1,223	1,054	2,277
	1996	February 18–19	1,452	1,178	2,630
	1997	January 19–20	906	1,335	2,241
	1997	February 13	797	918	1,715
counts	1998	January 29–30	1,110	908	2,018
floridamarine.com NOTE: No survey in 2008 ?	1999	January 06	842	1,023	1,865
	1999	February 23	900	1,123	2,023
	1999	March 06	960	1,400	2,360
	2000	January 16–17	634	1,012	1,646
	2000	January 26–27	1,138	1,085	2,223
	2001	January 05–06	1,559	1,741	3,300
	2002	March 01	864	894	1,758
	2003	January 09	1703	1140	2,843
	2003	January 21–22	1813	1314	3,127
	2003	January 26–28	1,705	1,311	3,016
	2004	February 20	1,198	1,307	2,505
	2005	January 26	1,594	1,549	3,143
	2006	February 13-17	1,639	1,474	3,113
	2007	January 30–February 1	1,412	1,405	2,817
	2009	January 19–23	2,153	1,654	3,807
	2010	January 12–15	<mark>2,780</mark>	<mark>2,296</mark>	<mark>5,076</mark>
	2011	January 20 and 24	2,432	2,402	4,834





































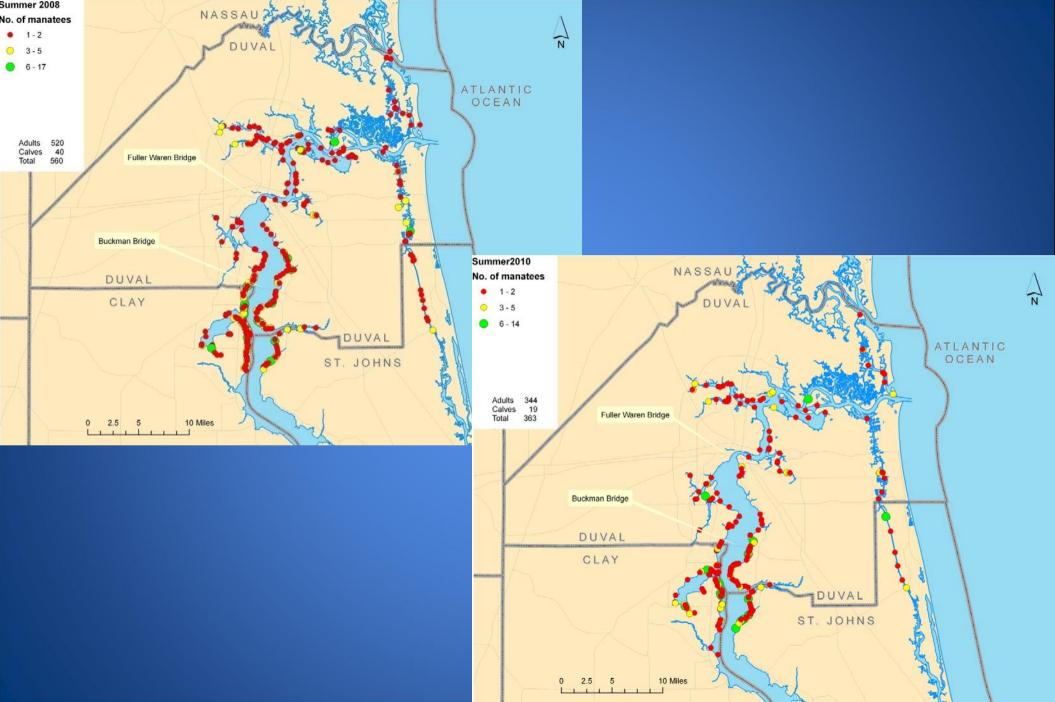


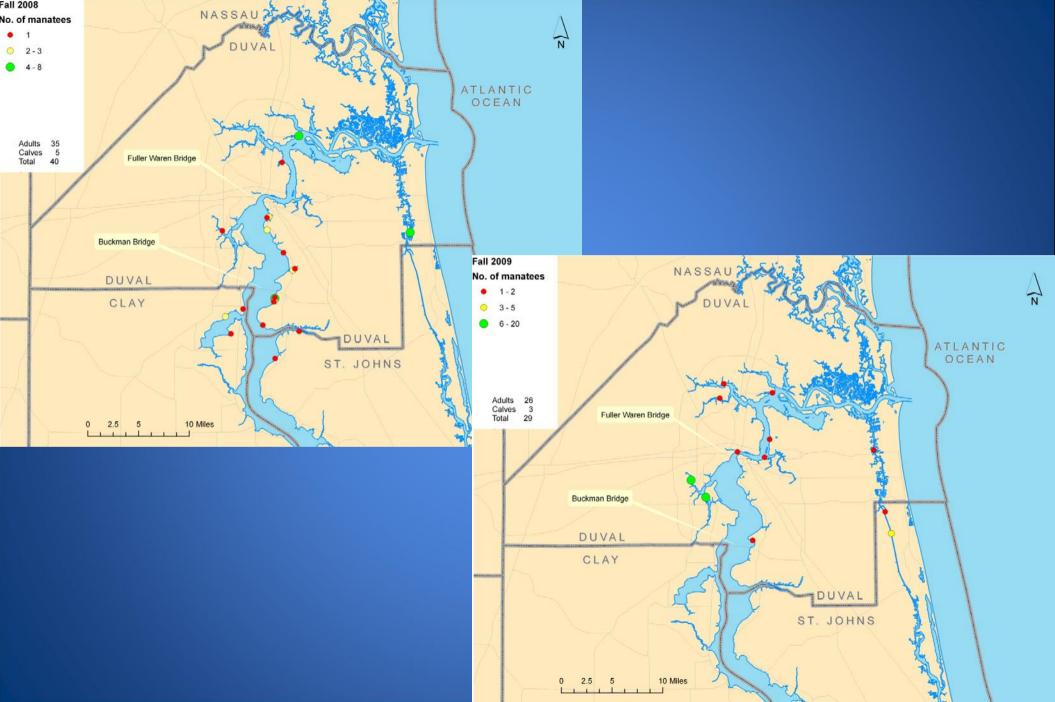


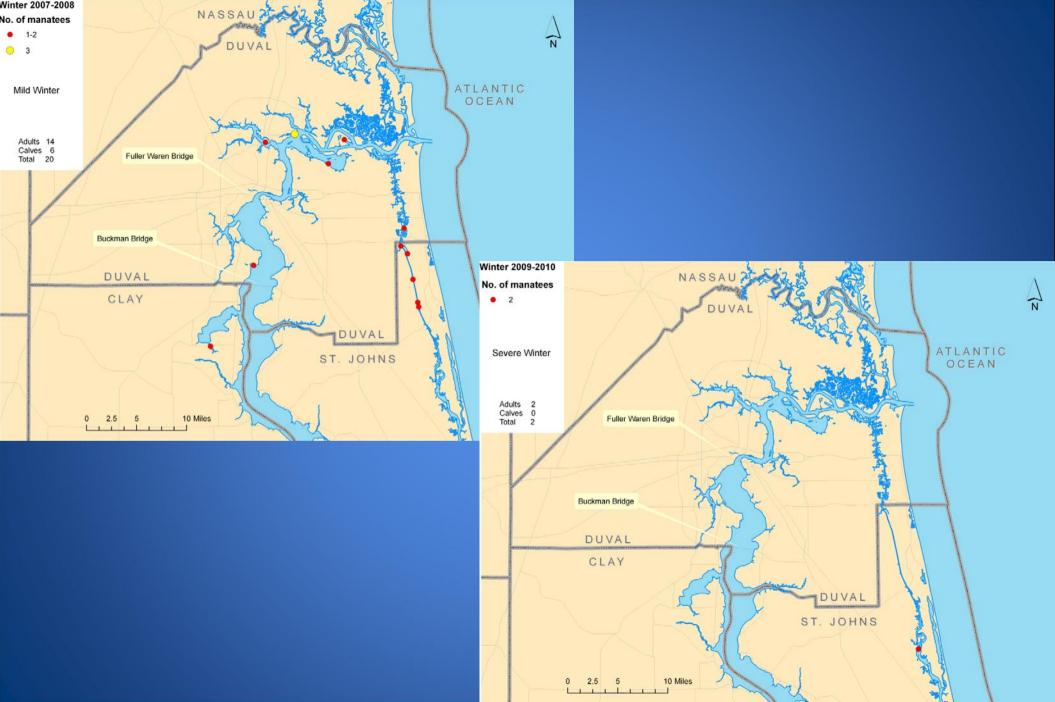


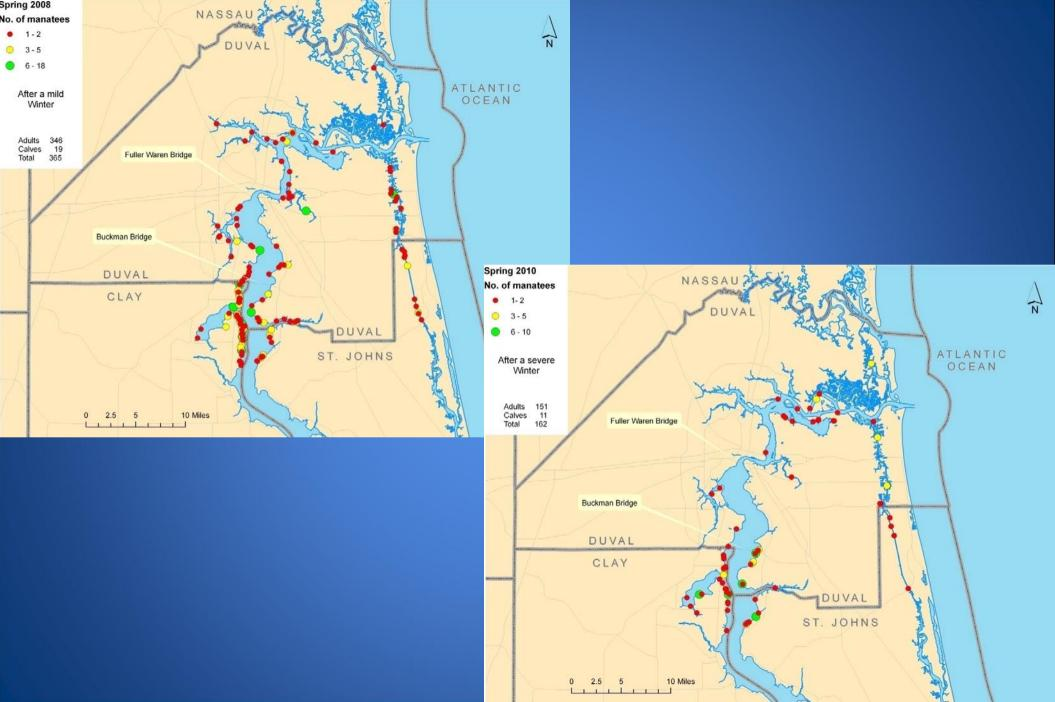






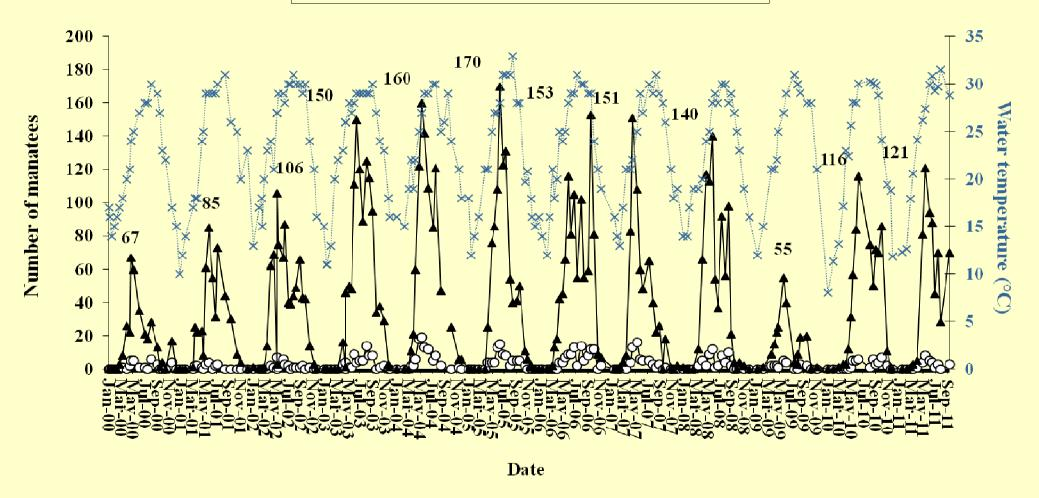




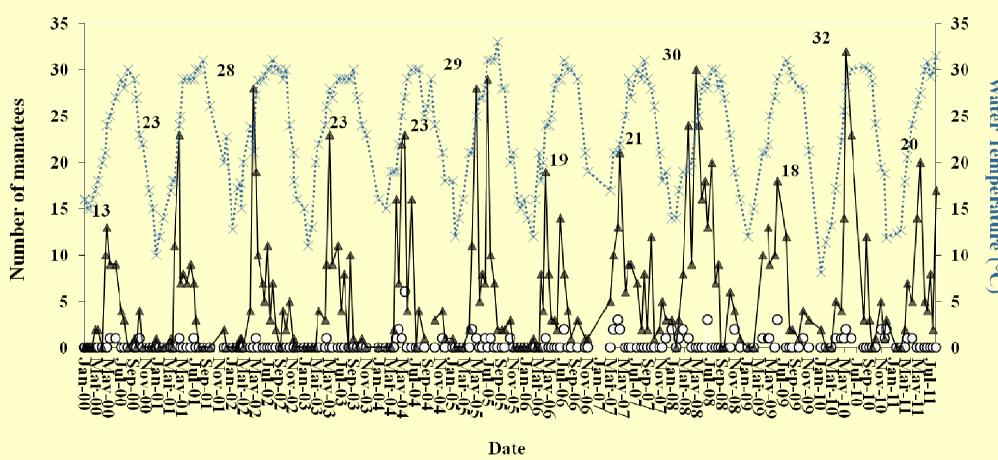


LSJR W-Temp









Submerged Aquatic Vegetation (SAV)



Freshwater

- Tape grass Vallisenaria americana
- Hyacinth Eichornia sp.
- Algae Hydrilla sp.

Marine

- Turtle grass Thalassia sp.
- Manatee grass Syringodium sp.
- Shoal grass Haladule sp.




Vallisenaria americana



Water Quality Monitoring



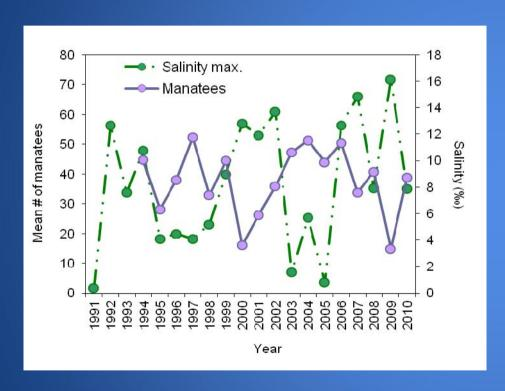
- Jacksonville University boat dock
- Water temperature
- Salinity

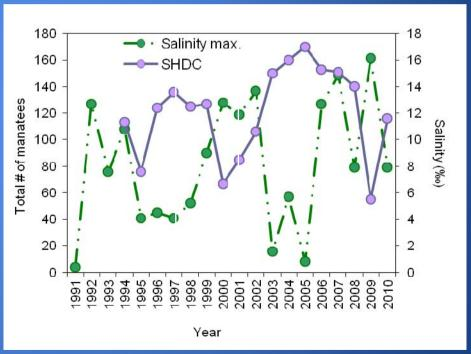


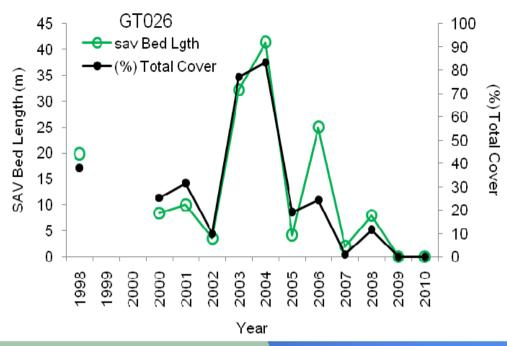


St. Johns River Report

http://www.sjrreport.com/

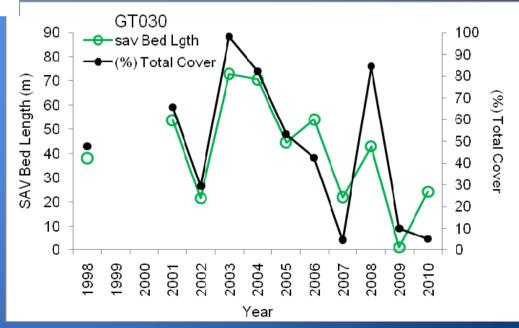






SJRWMD

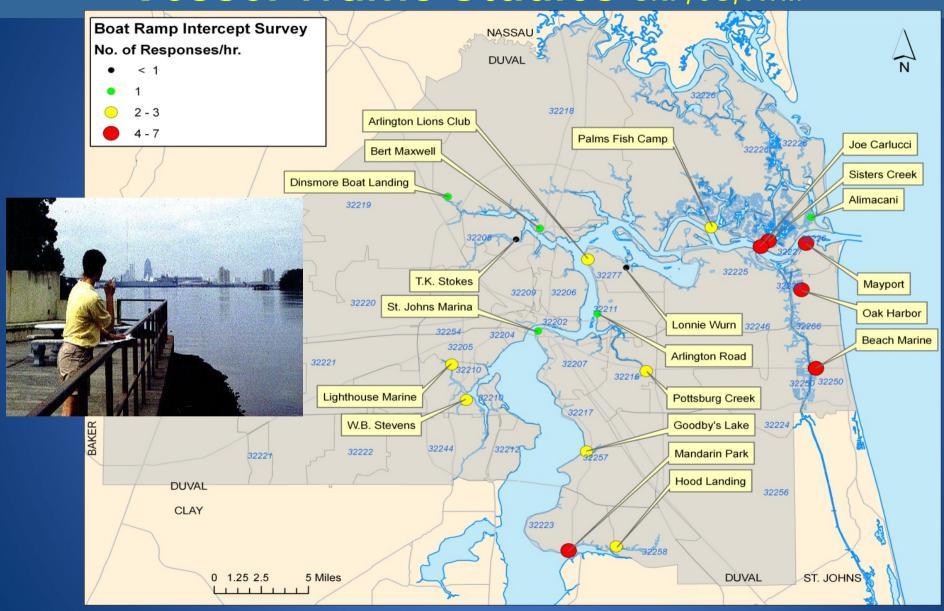
GT026 NAS JAX s







Vessel Traffic Studies unf, Ju, ATM



Warm Water Sources



- JEA Southside and Kennedy Power Plants
- JEA Waste Water Treatment Outfalls
- Other areas (Ortega Basin)
- Monitored daily between Nov Feb
- Blue Springs
- Scar patterns recorded









Manatee Protection



- Waterways activities/events
- Rescues & carcass recovery
- Other observations
- Special areas





Ron Nelson JEA

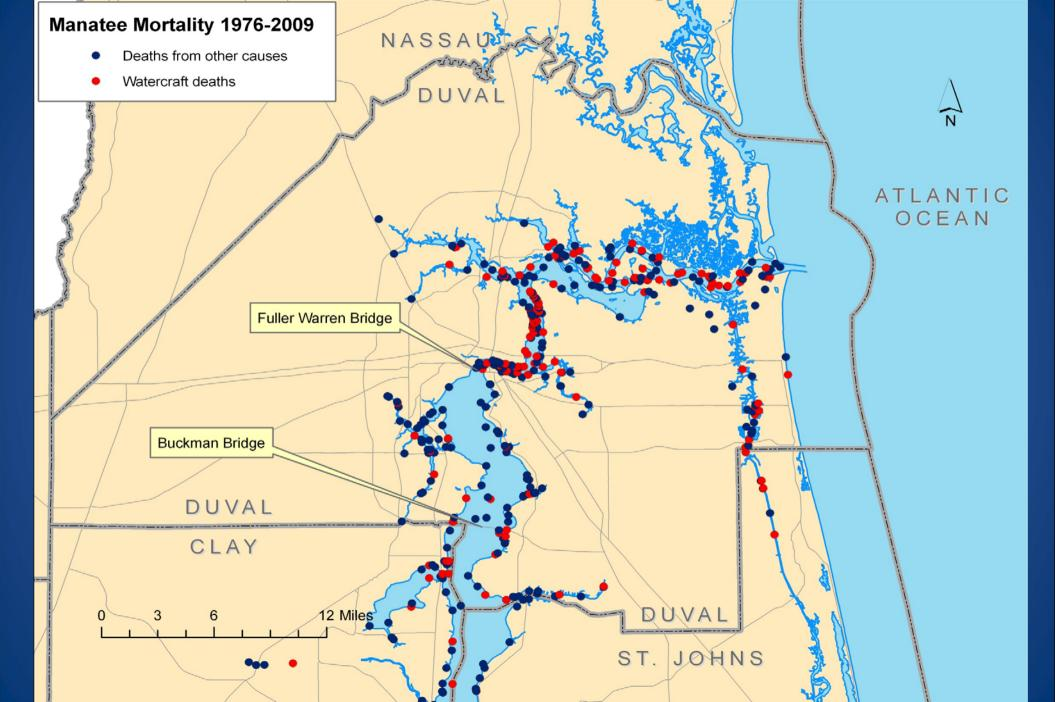


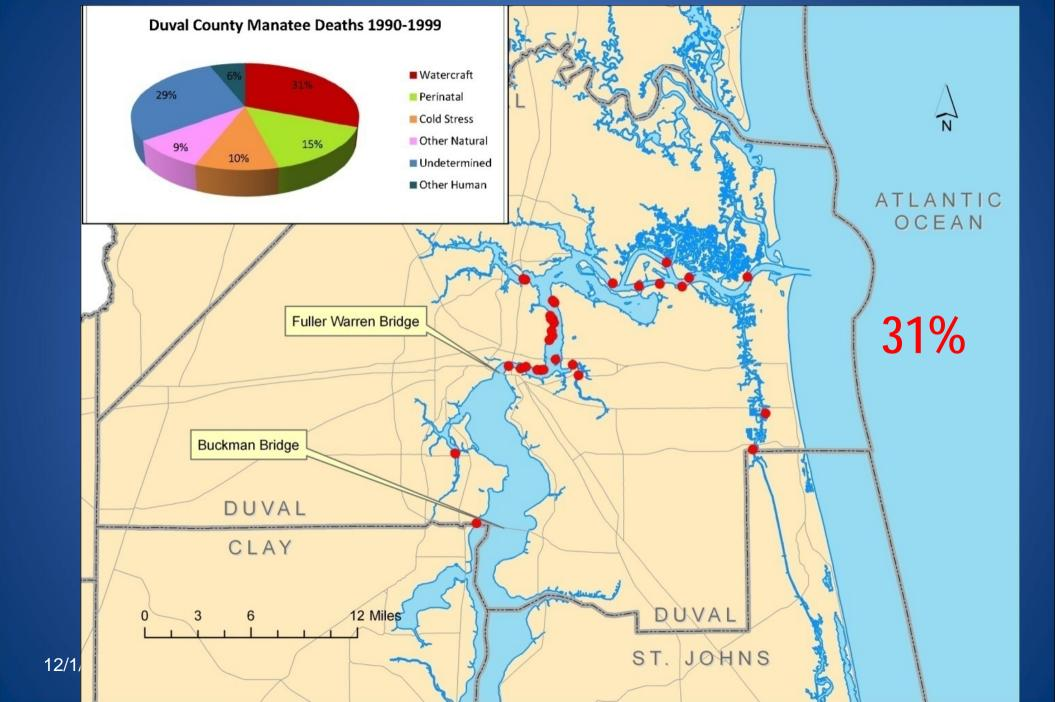


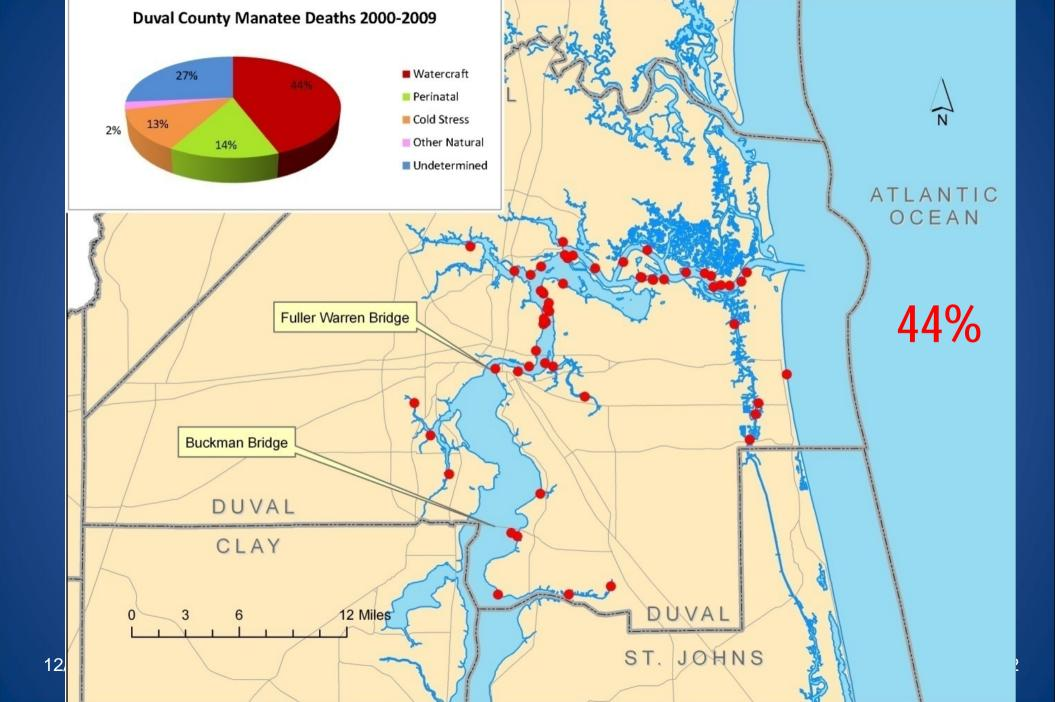




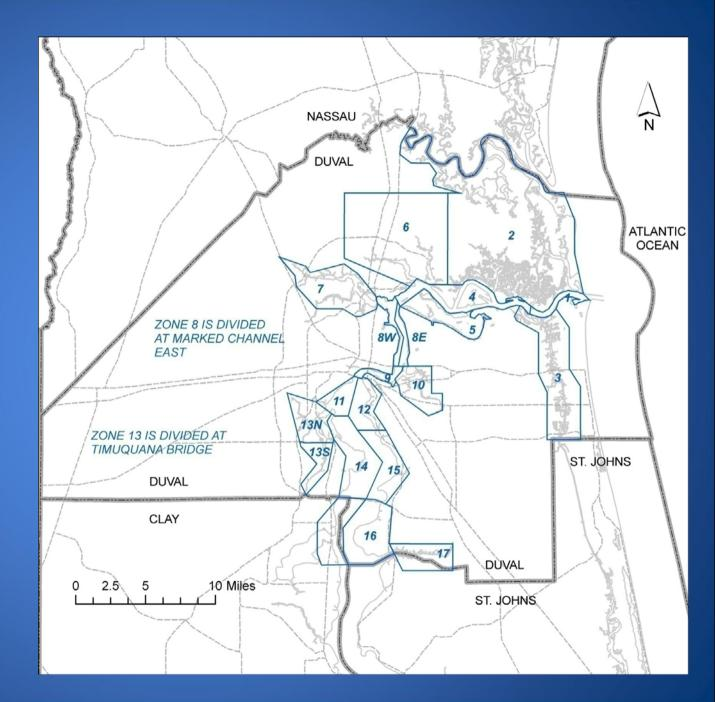




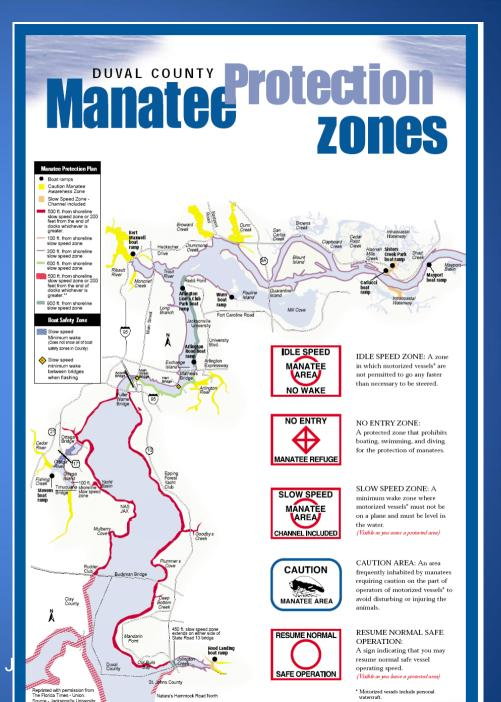




Zone Map



Original Zones



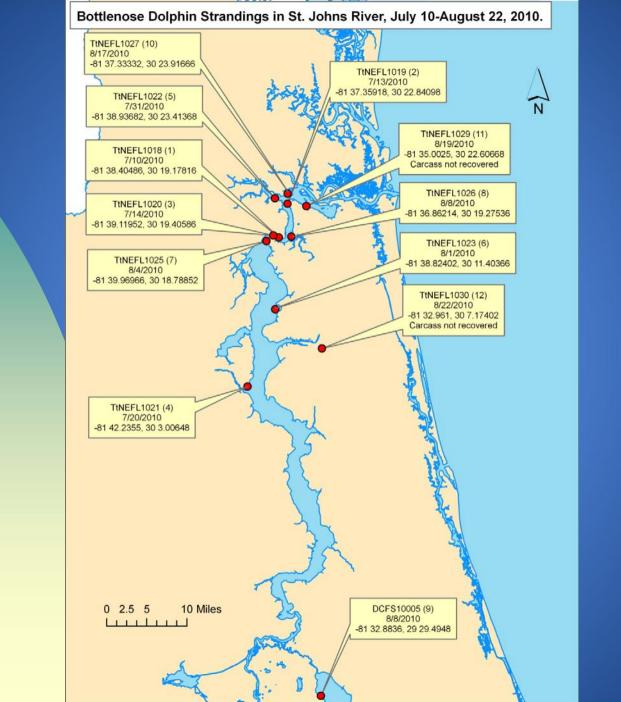
Current Zones

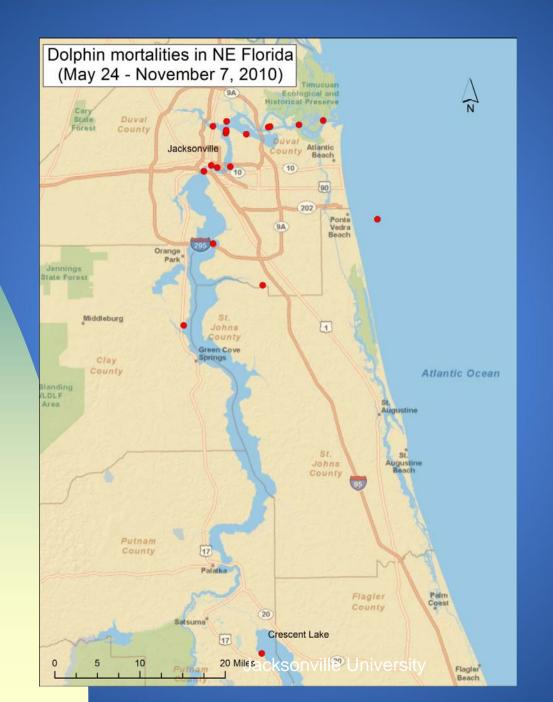
Manatee Protection zones Manates Protection Plan Boat ramps Caution Manates Awareness Zone Charmil Induded Sion Speed Zone 1000 ft. from shoreline slow speed zone. 100 ft. from shoreline slow speed zone. S00 ft. from shareline slow speed zone Sov speed ricksur with 1,000 ft. from shorelin store speed zone lide speed zone 25 mph between shoretime buffors Sion-speed share-to-share shares induded Stow speed PRITTUT MINE between bridges when flashing IDLE SPEED ZONE: A zone IDLE SPEED in which motorized vessels* are MANATEE not permitted to go any faster AREA than necessary to be steered. NO WAKE SLOW SPEED ZONE: A SLOW SPEED minimum wake some where MANATEE motorized vessels* must not be WHEN on a plane and must be level in the water. CHANNEL INCLUDED (Visible as you note: a protected area) CAUTION AREA: An area CAUTION frequently inhabited by manatees requiring caution on the part of operators of motorized vessels* to avoid disturbing or injuring the MANATEE AREA RESUME NORMAL SAFE RESUME NORMAL OPERATION: A sign indicating that you may resume normal safe ressel operating speed. SAFE OPERATION (Visible as you leave a protector area) * Motorced vessels include personal Reprinted with permission from "Zonos strave for Clay and St. Johns Counties are for interpolated purposes only Heler Breen Ck. Zones in Clay and St. John a counties are not included in the Deval County plan lock mark fines a work-law of sides of The **city's** (and 80000. These Zones area designation) only by that in rate.

Dolphins

Nellie at
Marineland is
Marinelands
TU'S Mascot












To report manatee or dolphin sightings and deaths, injuries, orphaned calves, tag sightings or harassment please contact:



JU

Phone: (904)-256-7575

<u>FWC</u>

Phone: 1-888-404-3922

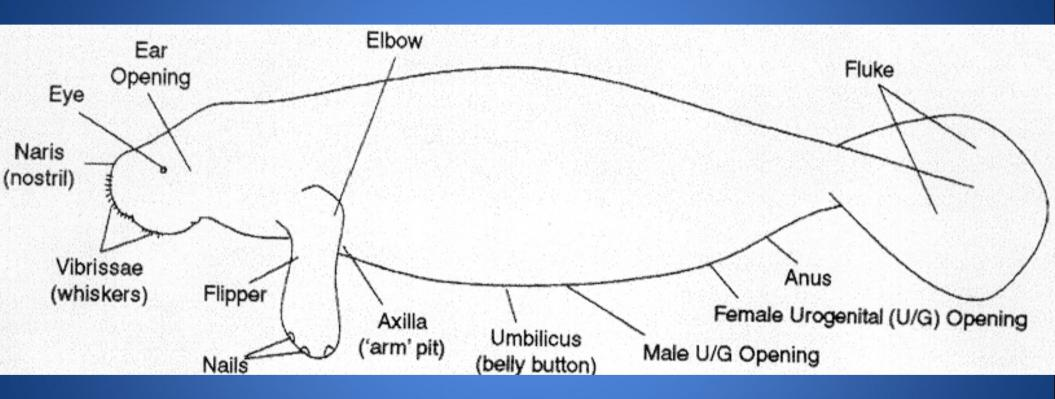
Cell: *FWC

Radio: VHF Ch.16

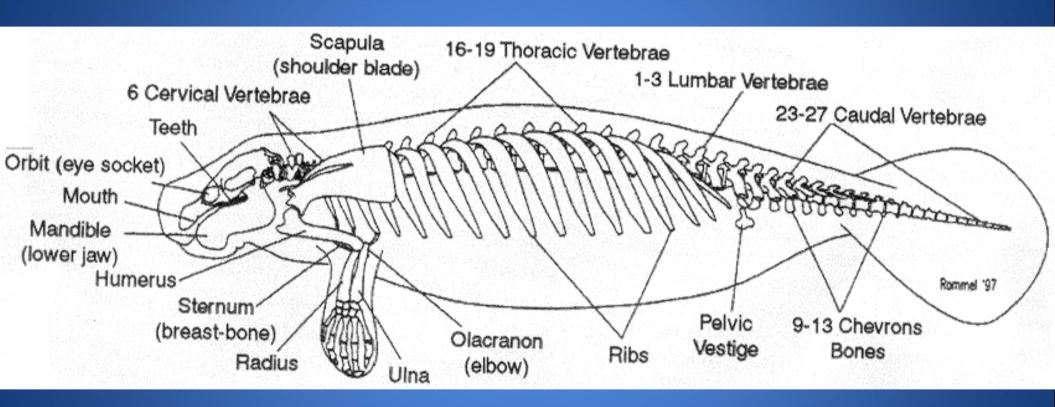
Marine Science Research Institute



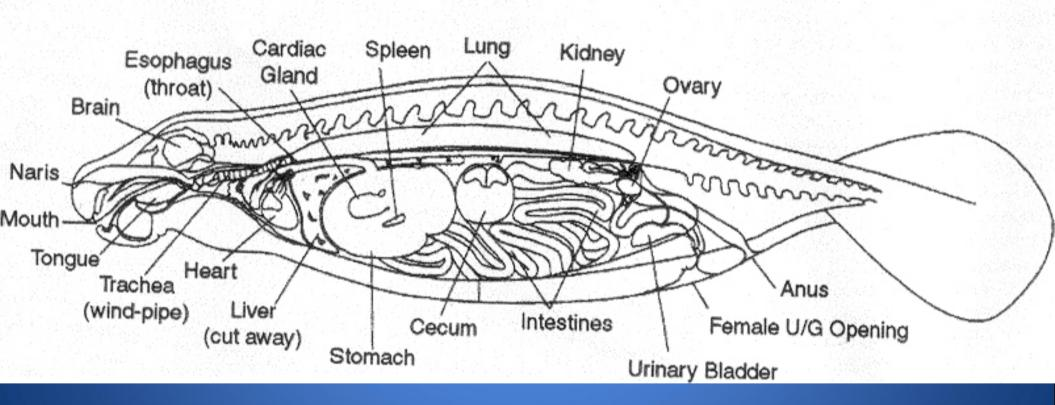




Source: FWCC, DEP, BPSM, FMRI.



Source: FWCC, DEP, BPSM, FMRI.



Source: FWCC, DEP, BPSM, FMRI.