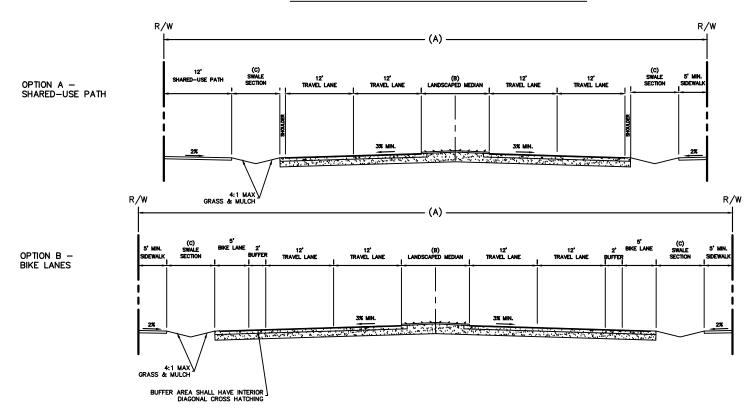


TRUCK ROUTE TYPICAL SECTION



RURAL RIGHT OF WAY		
А	В	С
60'	N/A	6.5'
80'	12'	10.5'
100'	12'	8.5'
120'	32'	8.5'



CITY OF JACKSONVILLE STANDARD

RURAL RIGHT OF WAY

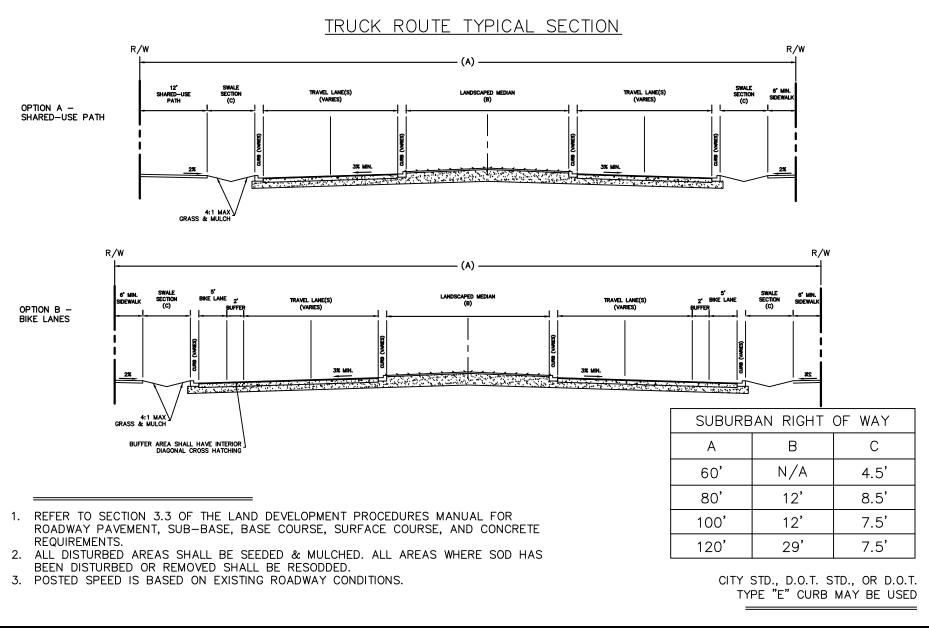
N.T.S.	PLATE P-115	
DATE DRAWN	1/31/17	
REVISED DATE	2/21/20	

^{1.} REFER TO SECTION 3.3 OF THE LAND DEVELOPMENT PROCEDURES MANUAL FOR ROADWAY PAVEMENT, SUB-BASE, BASE COURSE, SURFACE COURSE, AND CONCRETE REQUIREMENTS.

^{2.} ALL DISTURBED AREAS SHALL BE SEEDED & MULCHED. ALL AREAS WHERE SOD HAS BEEN DISTURBED OR REMOVED SHALL BE RESODDED TO SATISFACTION OF OWNER.

^{3.} BIKE LANES ALSO FUNCTION AS SHOULDERS.

^{4.} POSTED SPEED IS BASED ON EXISTING ROADWAY CONDITIONS.



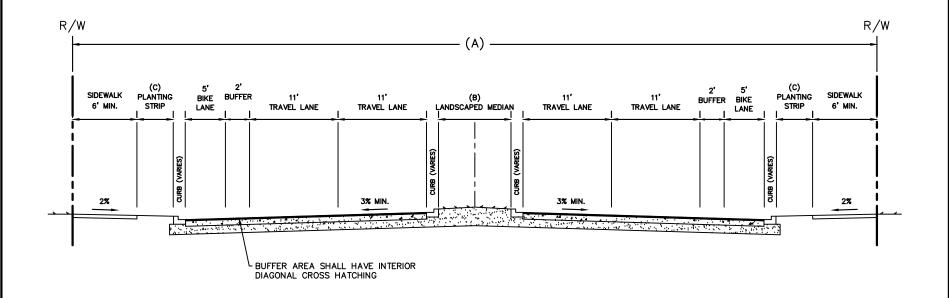


CITY OF JACKSONVILLE STANDARD

SUBURBAN RIGHT OF WAY

N.T.S.	PLATE P-116	
DATE DRAWN	1/31/17	
REVISED DATE	2/21/20	

TRUCK ROUTE TYPICAL SECTION



URBAN RIGHT OF WAY			
А	В	С	
60'	N/A	4.5'	
80'	12'	5.5'	
100'	12'	4.5'	
120'	29'	4.5'	

CITY STD., D.O.T. STD., OR D.O.T. TYPE "E" CURB MAY BE USED



CITY OF JACKSONVILLE STANDARD

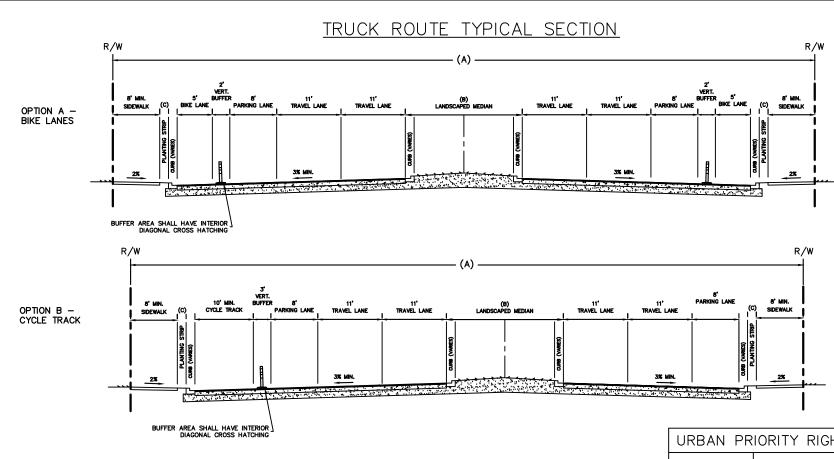
URBAN RIGHT OF WAY

N.T.S.	PLATE P-117	
DATE DRAWN	1/31/17	
REVISED DATE	2/21/20	

^{1.} REFER TO SECTION 3.3 OF THE LAND DEVELOPMENT PROCEDURES MANUAL FOR ROADWAY PAVEMENT, SUB-BASE, BASE COURSE, SURFACE COURSE, AND CONCRETE REQUIREMENTS.

^{2.} ALL DISTURBED AREAS SHALL BE SEEDED & MULCHED. ALL AREAS WHERE SOD HAS BEEN DISTURBED OR REMOVED SHALL BE RESODDED.

^{3.} POSTED SPEED IS BASED ON EXISTING ROADWAY CONDITIONS.



1.	REFER TO SECTION 3.3 OF THE LAND DEVELOPMENT PROCEDURES MANUAL FOR
	ROADWAY PAVEMENT, SUB-BASE, BASE COURSE, SURFACE COURSE, AND CONCRETE
	REQUIREMENTS.

^{2.} ALL DISTURBED AREAS SHALL BE SEEDED & MULCHED. ALL AREAS WHERE SOD HAS BEEN DISTURBED OR REMOVED SHALL BE RESODDED.

URBAN PRIORITY RIGHT OF WAY			
A B C			
80'	N/A	3'	
100'	N/A	1.5'	
120'	17'	1.5'	

CITY STD., D.O.T. STD., OR D.O.T. TYPE "E" CURB MAY BE USED

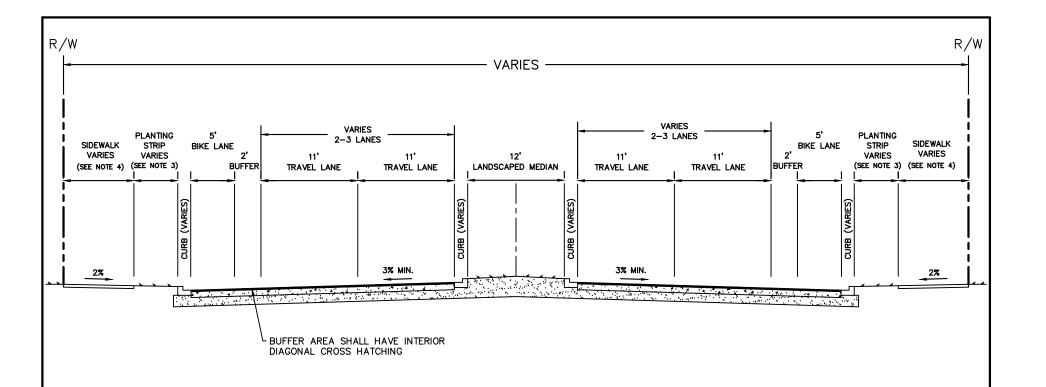


CITY OF JACKSONVILLE STANDARD

URBAN PRIORITY
RIGHT OF WAY

N.T.S.	PLATE P-118	
DATE DRAWN	1/31/17	
REVISED DATE	7/10/20	

^{3.} POSTED SPEED IS BASED ON EXISTING ROADWAY CONDITIONS.



PAVING CURB & GUTTER W/ MEDIAN

- 1. ALL DISTURBED AREAS SHALL BE SEEDED & MULCHED. ALL AREAS WHERE SOD HAS BEEN DISTURBED OR REMOVED SHALL BE RESODDED.
- 2. NUMBER OF THROUGH LANES VARIES BETWEEN 4 TO 6 DEPENDING ON RIGHT-OF-WAY WIDTH.
- 3. PLANTING STRIP TO HAVE A DESIRED MINIMUM OF 5' WIDTH. 8' IS DESIRED IF STREET TREES ARE INCLUDED.
- 4. MINIMUM SIDEWALK WIDTH DETERMINED BY DEVELOPMENT AREA:

URBAN = 6' DOWNTOWN = 8'

SUBURBAN = 6' URBAN PRIORITY = 8'

RURAL = 5'

5. POSTED SPEED : ≥ 35 MPH.



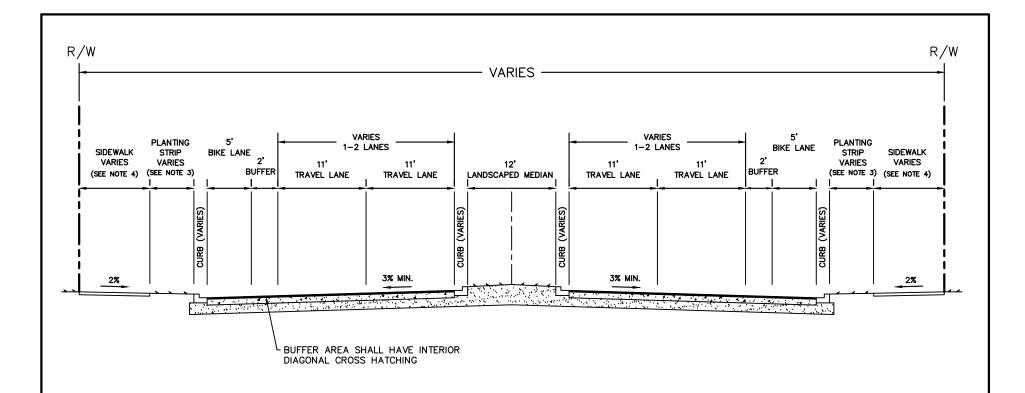
CITY OF JACKSONVILLE STANDARD

STREET CLASSIFICATION THOROUGHFARE

N.T.S. PLATE P-119

DATE DRAWN 1/31/17

REVISED DATE 2/21/20



PAVING CURB & GUTTER W/ MEDIAN

- 1. ALL DISTURBED AREAS SHALL BE SEEDED & MULCHED. ALL AREAS WHERE SOD HAS BEEN DISTURBED OR REMOVED SHALL BE RESODDED.
- 2. NUMBER OF THROUGH LANES VARIES BETWEEN 2 TO 4 DEPENDING ON RIGHT-OF-WAY WIDTH.
- 3. PLANTING STRIP TO HAVE A DESIRED MINIMUM OF 5' WIDTH. 8' IS DESIRED IF STREET TREES ARE INCLUDED.
- 4. MINIMUM SIDEWALK WIDTH DETERMINED BY DEVELOPMENT AREA:

URBAN = 6' DOWNTOWN = 8'

SUBURBAN = 6' URBAN PRIORITY = 8'

RURAL = 5'

5. POSTED SPEED: ≤ 35 MPH.

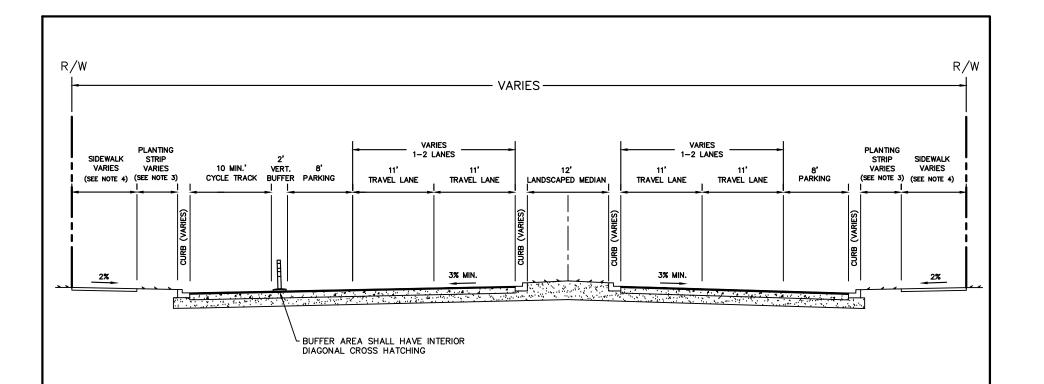


CITY OF JACKSONVILLE STANDARD

STREET CLASSIFICATION BOULEVARD N.T.S. PLATE P-120

DATE DRAWN 1/31/17

REVISED DATE 2/21/20



PAVING CURB & GUTTER W/ PARKING

- 1. ALL DISTURBED AREAS SHALL BE SEEDED & MULCHED. ALL AREAS WHERE SOD HAS BEEN DISTURBED OR REMOVED SHALL BE RESODDED.
- 2. NUMBER OF THROUGH LANES VARIES BETWEEN 2 TO 4 DEPENDING ON RIGHT-OF-WAY WIDTH.
- 3. PLANTING STRIP TO HAVE A DESIRED MINIMUM OF 5' WIDTH. 8' IS DESIRED IF STREET TREES ARE INCLUDED.
- 4. MINIMUM SIDEWALK WIDTH DETERMINED BY DEVELOPMENT AREA:

URBAN = 6'DOWNTOWN = 8'

SUBURBAN = 6'URBAN PRIORITY = 8'

RURAL = 5'

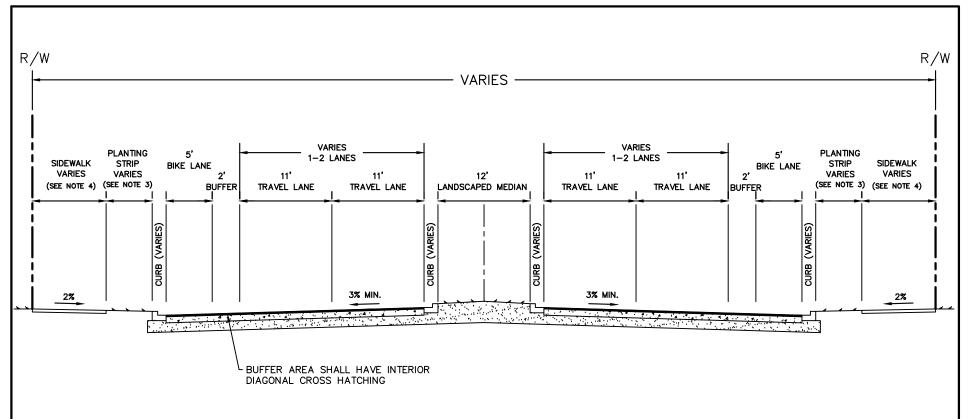
5. POSTED SPEED: ≤ 35 MPH.



CITY OF JACKSONVILLE *STANDARD*

STREET CLASSIFICATION DOWNTOWN BOULEVARD

N.T.S.	PLATE P-121	
DATE DRAWN	1/31/17	
REVISED DATE	7/10/20	



- 1. ALL DISTURBED AREAS SHALL BE SEEDED & MULCHED. ALL AREAS WHERE SOD HAS BEEN DISTURBED OR REMOVED SHALL BE RESODDED.
- 2. NUMBER OF THROUGH LANES VARIES BETWEEN 2 TO 4 DEPENDING ON RIGHT-OF-WAY WIDTH.
- 3. PLANTING STRIP TO HAVE A DESIRED MINIMUM OF 5' WIDTH. 8' IS DESIRED IF STREET TREES ARE INCLUDED.
- 4. MINIMUM SIDEWALK WIDTH DETERMINED BY DEVELOPMENT AREA:

URBAN = 6' DOWNTOWN = 8' SUBURBAN = 6' URBAN PRIORITY = 8'

RURAL = 5'

5. POSTED SPEED: ≤ 35 MPH.



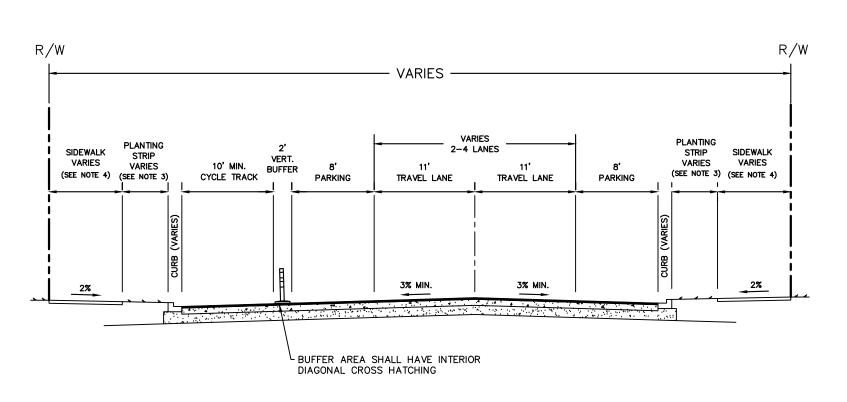
CITY OF JACKSONVILLE STANDARD

STREET CLASSIFICATION AVENUE

N.T.S. PLATE P-122

DATE DRAWN 1/31/17

REVISED DATE 2/21/20



- 1. ALL DISTURBED AREAS SHALL BE SEEDED & MULCHED. ALL AREAS WHERE SOD HAS BEEN DISTURBED OR REMOVED SHALL BE RESODDED.
- 2. NUMBER OF THROUGH LANES VARIES BETWEEN 2 TO 4 DEPENDING ON RIGHT-OF-WAY WIDTH.
- 3. PLANTING STRIP TO HAVE A DESIRED MINIMUM OF 5' WIDTH. 8' IS DESIRED IF STREET TREES ARE INCLUDED.
- 4. MINIMUM SIDEWALK WIDTH DETERMINED BY DEVELOPMENT AREA:

URBAN = 6' DOWNTOWN = 8' SUBURBAN = 6' URBAN PRIORITY = 8'

RURAL = 5'

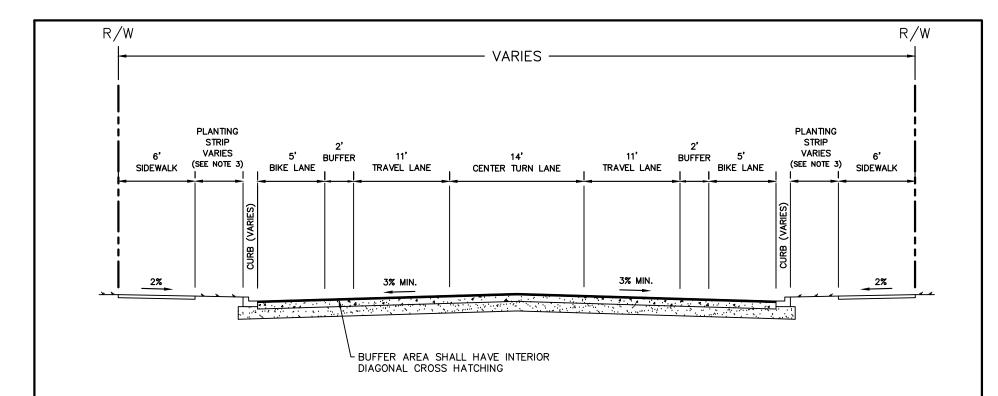
5. POSTED SPEED: ≤ 35 MPH.



CITY OF JACKSONVILLE STANDARD

STREET CLASSIFICATION DOWNTOWN AVENUE

N.T.S.	PLATE	P-123
DATE DRAWN	1/31	/17
REVISED DATE	7/	10/20



4. POSTED SPEED: ≤ 35 MPH.



CITY OF JACKSONVILLE STANDARD

STREET CLASSIFICATION LIMITED AVENUE

N.T.S. PLATE P-124

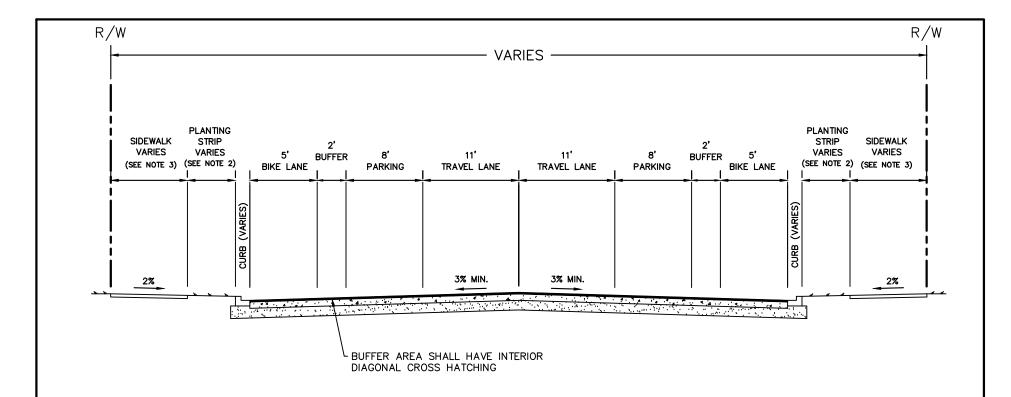
DATE DRAWN 9/9/20

REVISED DATE --/--

REFER TO SECTION 3.3 OF THE LAND DEVELOPMENT PROCEDURES MANUAL FOR REFER TO SECTION 3.3
OF THE LAND DEVELOPMENT PROCEDURES MANUAL FOR ROADWAY PAVEMENT, SUB-BASE, BASE
COURSE, SURFACE COURSE, AND CONCRETE REQUIREMENTS.

^{2.} ALL DISTURBED AREAS SHALL BE SEEDED & MULCHED. ALL AREAS WHERE SOD HAS BEEN DISTURBED OR REMOVED SHALL BE RESODDED.

^{3.} PLANTING STRIP TO HAVE A DESIRED MINIMUM OF 5' WIDTH. 8' IS DESIRED IF STREET TREES ARE INCLUDED.



CURB & GUTTER W/ PARKING

- 1. ALL DISTURBED AREAS SHALL BE SEEDED & MULCHED. ALL AREAS WHERE SOD HAS BEEN DISTURBED OR REMOVED SHALL BE RESODDED.
- 2. PLANTING STRIP TO HAVE A DESIRED MINIMUM OF 5' WIDTH. 8' IS DESIRED IF STREET TREES ARE INCLUDED.
- 3. MINIMUM SIDEWALK WIDTH DETERMINED BY DEVELOPMENT AREA:

URBAN = 6' DOWNTOWN = 8'

SUBURBAN = 6' URBAN PRIORITY = 8'

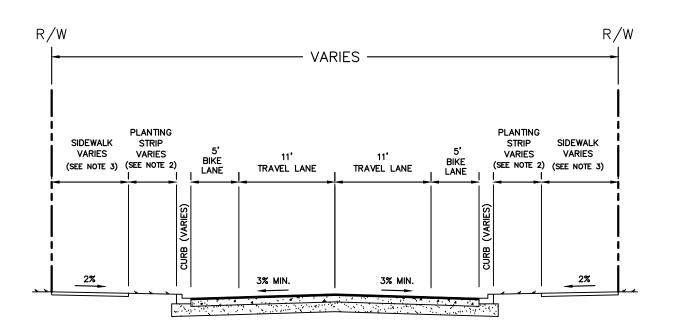
RURAL = 5'

4. POSTED SPEED: ≤ 25 MPH.



CITY OF JACKSONVILLE STANDARD STREET CLASSIFICATION
NEIGHBORHOOD
COMMERCIAL STREET

N.T.S.	PLATE P-125	
DATE DRAWN	1/31/17	
REVISED DATE	7/10/20	



- 1. ALL DISTURBED AREAS SHALL BE SEEDED & MULCHED. ALL AREAS WHERE SOD HAS BEEN DISTURBED OR REMOVED SHALL BE RESODDED.
- 2. PLANTING STRIP TO HAVE A DESIRED MINIMUM OF 5' WIDTH. 8' IS DESIRED IF STREET TREES ARE INCLUDED.
- 3. MINIMUM SIDEWALK WIDTH DETERMINED BY DEVELOPMENT AREA:

URBAN = 6' DOWNTOWN = 8'

SUBURBAN = 6' URBAN PRIORITY = 8'

RURAL = 5'

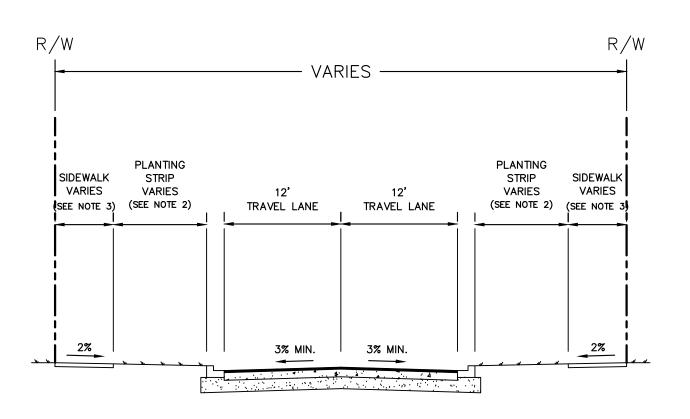
- 4. CROSS SECTION CAN INCLUDE EITHER A 5' BIKE LANE AND NO PARKING <u>OR</u> PARKING LANES AND SHARROWS.
- 5. POSTED SPEED: ≤ 25 MPH.



CITY OF JACKSONVILLE STANDARD

STREET CLASSIFICATION
NEIGHBORHOOD
RESIDENTIAL STREET

N.T.S.	PLATE	P-126
DATE DRAWN	1/31/17	
REVISED DATE	2/21/20	



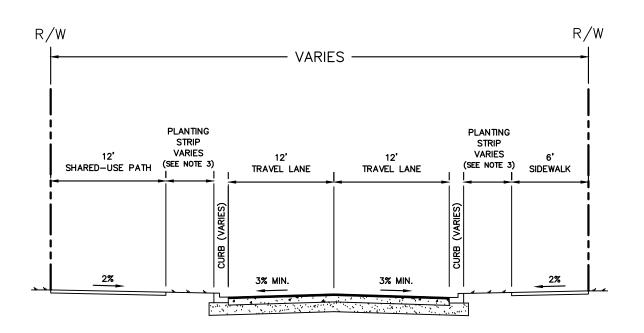
- ALL DISTURBED AREAS SHALL BE SEEDED & MULCHED. ALL AREAS WHERE SOD HAS BEEN DISTURBED OR REMOVED SHALL BE RESODDED.
- PLANTING STRIP TO HAVE A DESIRED MINIMUM OF 5' WIDTH. 8' IS DESIRED IF STREET TREES ARE INCLUDED.
- 3. OPTION A) 5' SIDEWALK ON BOTH SIDES OF THE STREET OPTION B) 6' SIDEWALK ON ONE SIDE OF THE STREET
- 4. POSTED SPEED : ≤ 25 MPH.



CITY OF JACKSONVILLE STANDARD

STREET CLASSIFICATION RESIDENTIAL LOCAL SUBDIVISION STREET

N.T.S.	PLATE P-127	
DATE DRAWN	10/6/17	
REVISED DATE	2/21/20	



4. POSTED SPEED: ≤ 35 MPH.



CITY OF JACKSONVILLE STANDARD

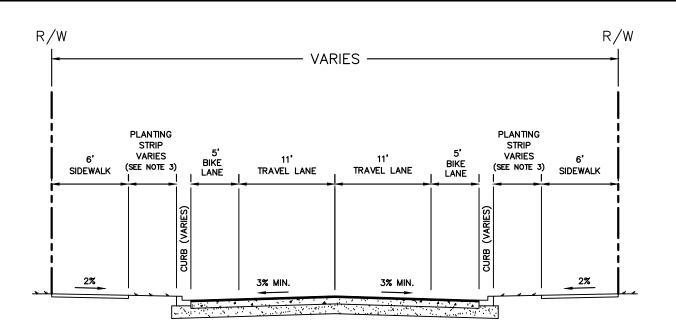
STREET CLASSIFICATION INDUSTRIAL STREET

N.T.S.	PLATE	P-128
DATE DRAWN	9/9,	/20
REVISED DATE	/-	/

^{1.} REFER TO SECTION 3.3 OF THE LAND DEVELOPMENT PROCEDURES MANUAL FOR REFER TO SECTION 3.3 OF THE LAND DEVELOPMENT PROCEDURES MANUAL FOR ROADWAY PAVEMENT, SUB-BASE, BASE COURSE, SURFACE COURSE, AND CONCRETE REQUIREMENTS.

^{2.} ALL DISTURBED AREAS SHALL BE SEEDED & MULCHED. ALL AREAS WHERE SOD HAS BEEN DISTURBED OR REMOVED SHALL BE RESODDED.

^{3.} PLANTING STRIP TO HAVE A DESIRED MINIMUM OF 5' WIDTH. 8' IS DESIRED IF STREET TREES ARE INCLUDED.



4. POSTED SPEED: ≤ 35 MPH.



CITY OF JACKSONVILLE STANDARD

STREET CLASSIFICATION BUSINESS PARK STREET

N.T.S.	PLATE P-129
DATE DRAWN	9/9/20
REVISED DATE	//

^{1.} REFER TO SECTION 3.3 OF THE LAND DEVELOPMENT PROCEDURES MANUAL FOR REFER TO SECTION 3.3 OF THE LAND DEVELOPMENT PROCEDURES MANUAL FOR ROADWAY PAVEMENT, SUB-BASE, BASE COURSE, SURFACE COURSE, AND CONCRETE REQUIREMENTS.

^{2.} ALL DISTURBED AREAS SHALL BE SEEDED & MULCHED. ALL AREAS WHERE SOD HAS BEEN DISTURBED OR REMOVED SHALL BE RESODDED.

^{3.} PLANTING STRIP TO HAVE A DESIRED MINIMUM OF 5' WIDTH. 8' IS DESIRED IF STREET TREES ARE INCLUDED.