

CONSERVATION AREA



TRAIL GUIDE



mos.saraqxaj.www (604) 630-CITY (2489) 851 N. Market Street • Jacksonville, FL 32202

PRESERVATION PROJECT CITY OF JACKSONVILLE





them through the contact information below. management of this property, please direct property. If you have questions regarding the partners with the District in managing this purchase properties. The City of Jacksonville local governments and other agencies to River Water Management District works with This property is an example of how the St. Johns



іпідех. Інті. available at www.sirwmd.com/recreationguide/ (800) RALLY-22; an online version is property. The guide is available by calling maps and information about each to the public properties, which includes Recreation Guide to District Lands, a free guide kiosks. The District also publishes its erects entrance signs and informational educational opportunities, the District To inform the public of recreational and

conservation projects. closed, due to ongoing construction or 2 percent of the District's lands are hunting, fishing and picnicking. Just horseback riding, canoeing, camping, include hiking, biking, wildlife viewing, conservation. Some of the popular uses activities that are compatible with District buys is open to the public for Ninety-eight percent of the land the

education. provides a place for environmental habitat, opens the land for recreation and ownership protects wildlife and plant In addition, putting land into public

Florida for the state's future generations. purchases preserve part of "natural" Beyond meeting that goal, District land

beneath the land's boundaries. water resources within, adjoining or main goal of buying land is to protect the are far-reaching for the public. The District's When the District buys land, the benefits


PURCHASING LAND

Trail use

The majority of lands owned and/or managed by the St. Johns River Water Management District use existing roads or fire lines, maintained primarily for land management activities, as trails. Maintenance activities (e.g., harrowing fire lines) will temporarily cause the surface of these areas to be uneven or to have unstable soils.

All trails are designated "multiple use" for hiking, bicycling and horseback riding unless otherwise noted. Multiuse trails will be marked with a 4-inch diamond, with double diamonds indicating a change in direction. These are your trails, for your pleasure and enjoyment. Please be courteous to other trail users and use trail etiquette.

Plan ahead. Many of the trails are "back country trails" where you may not encounter another trail user or find shelter from the weather. Plan accordingly for your safety!



TRAIL ETIQUETTE

Hikers yield to equestrians, and bicyclists yield to both.

Let a horse and rider know of your presence (to avoid spooking horse or rider). Equestrian users, please ride single file in one track (in both directions) on two-track trails to leave the other track firm and stable for other users.

Keep dogs on a leash.


Animal and plant life are protected. Do not kill, trap or molest any mammal, bird, reptile or amphibian. Do not pick, cut, carve, break off limbs from, or mutilate any plant life.

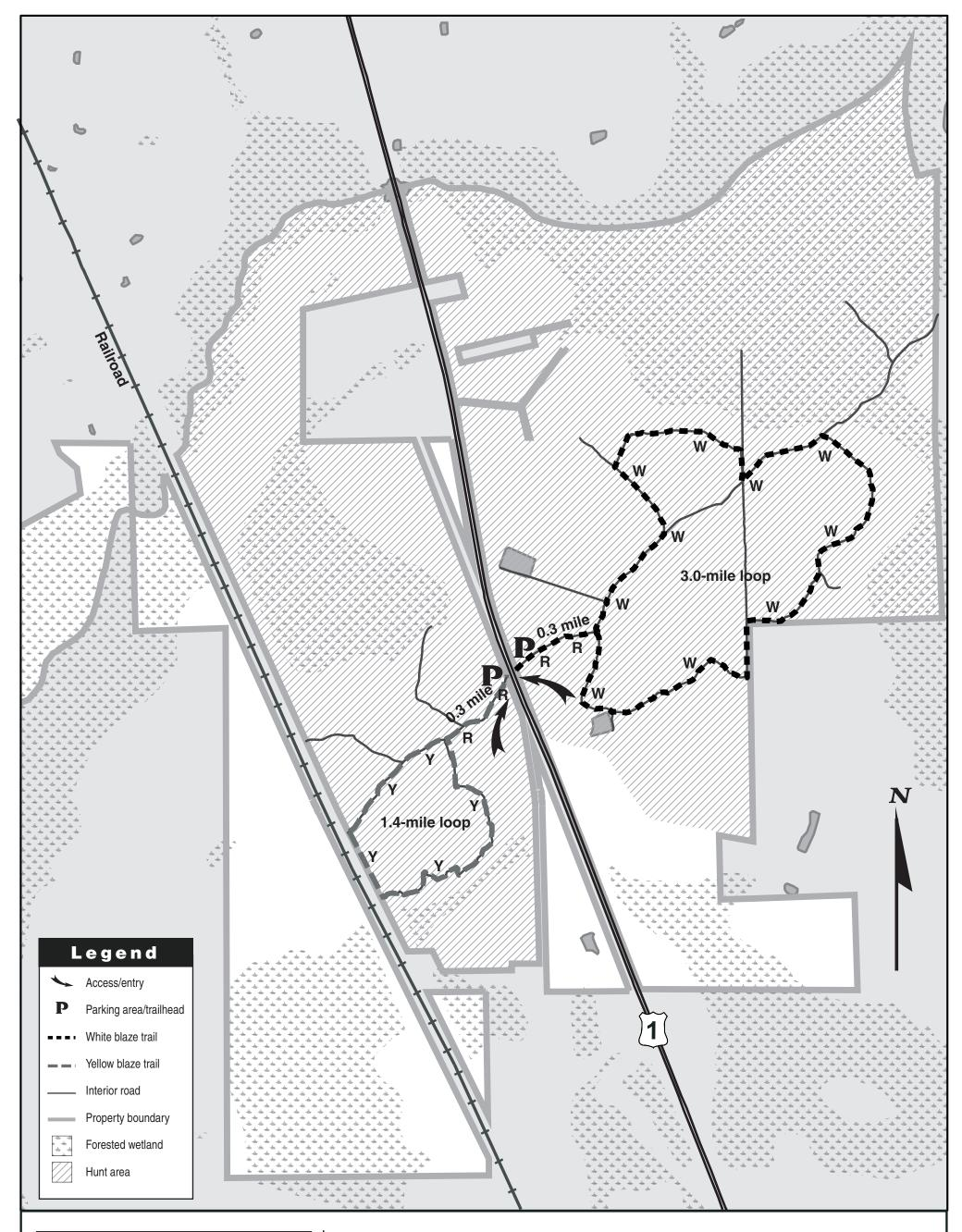
Pack it in, pack it out. Leave only the minimum trace of your travels on the trail and take only memories.

COMFORT AND SAFETY

- Many trails offer no shade or shelter, so be prepared for sun, excessive heat or sudden thunderstorms. Make sure you have plenty of water, snacks, sunscreen and insect repellent.
- Many District lands are wildlife management areas (WMAs) where hunting occurs. Please check for hunting dates and areas before using trails.
- Although most District lands do not permit motorized vehicular access, you may occasionally encounter staff vehicles and equipment.

The District and City of Jacksonville hope you have an enjoyable trail experience.







Trail Guide Thomas Creek Conservation Area

Activities allowed on property

- Wildlife viewing
- Hiking
- Bicycling
- Horseback riding

Thomas Creek trails

White blaze — **W**Yellow blaze — **Y**Red blaze connector — **R**